

This Saturday will be a new BMCU event, In Coalville we can regroup near Main the Chalk Creek Valley Run. The weather Street and 100 North (Chalk Creek Road). this weekend is predicted to be perfect for There's a Chevron nearby on Main St. We LBC's.

We have some options for getting to Coalville and the Chalk Creek Valley. This be- Early plans had included a short stretch of ing early May, Highway 65 may still be un- well maintained unpaved road from the der seasonal closure. If that's the case we top of Chalk Creek towards Evanston. Due have options. We can finalize the details to the recent rains and snow it may be by Saturday morning.

Basically, the run is from the Hogle Zoo in view the scenery from the other direction. SLC, up Emigration Canyon and on to Coalville. If Hwy 65 is open we can go Back in Coalville, we can head west, over Big Mountain to East Canyon and on around Echo Reservoir to the original two to Henefer and Coalville all on two lane. If lane (paved) Lincoln Highway and up red 65 is closed Roger Davis will lead the group rock Echo Canyon along the toe of the from Mt Dell where we take I-80 east to the cliffs. Echo Canyon has a lot of history in-US 40 Junction (Silver Creek.) There is a Sinclair station to re-gather people and Express route, the Lincoln Highway, and the pickup those from PC, Heber, and ... Then we head south on US 40 to the Kearns a disagreement between Utah and the US Blvd, Kamas exit, only a couple of miles. government in the form of the US army. Left at the bottom of the ramp. Part way up the hill, turn left and through Brown's After that a leisurely run down I-84 along Canyon. At the "T", turn left and go past the Upper Weber River to Taggert's may be Rockport Reservoir. A very pretty drive! in order. Go under I-80, right, past the old Spring Chicken Inn, back over I-80 and into Coal- Let's meet at Hogle Zoo around 9:30 for a ville.

will then head all the way up Chalk Creek valley on a lovely low traffic road.

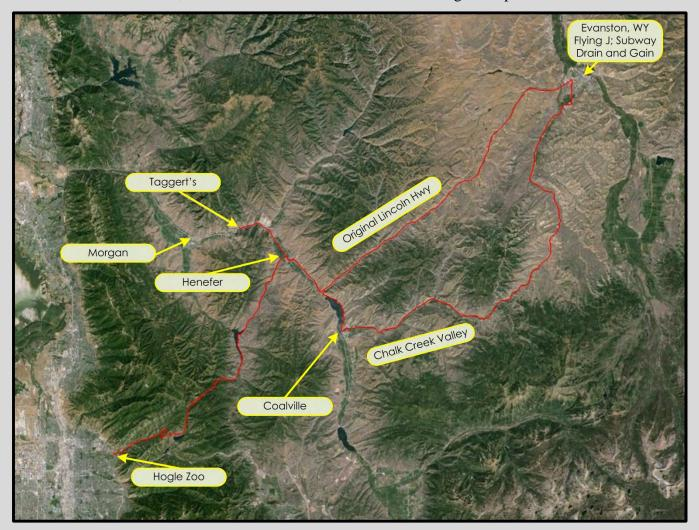
best to avoid that section now. An alternative is to return down Chalk Creek and

cluding the transcontinental railroad, Pony unused cliff-top battlements left over from

10am departure.

Rob Foye

Original planned route: **to be modified** a bit for our springtime road conditions. <u>The upper portion of the loop to Evanston is being dropped</u> due to spring conditions and Mt. Dell to East Canyon still has seasonal closure. In drier, summertime conditions the full route is a great trip.





Lincoln Highway in Echo Canyon, Utah circa 1927.



Photos from University of Minnesota.

MEMORIAL WEEKEND TOUR KANAB, UT AND NORTH RIM G.C.

This year, the **<u>BMCU Memorial Day tour</u>** will be to the Kanab area and the North Rim of the Grand Canyon. What a beautiful location!

On <u>Saturday, May 23</u>, we will meet in the lot on 11010 South Redwood Rd. This is the same place we started this year for the Eureka Run and from where we left for Bryce Canyon, last year. It has paved parking for us and there are restrooms available, also.

Because Kanab is an additional 67 miles beyond Panguich, we will be starting just a little bit earlier this year to take advantage of the cooler morning temperatures and extra travel time. We will meet at 7am and have wheels up at 7:30am. The route is the same as our Tour last year and except for a few miles, is marked as a Scenic route all the way to Kanab. Jill and I just drove this route in the middle of March and it is amazingly pretty. Nice winding, two lane highway with light traffic. We will continue south past the Bryce turnoff and go through the wonderful, small towns of Hatch, Glendale, Orderville, and, my favorite, Mount Carmel Jct., then, on to Kanab.

If you did not get a room in Kanab or would just like to drive along with us for a while, the first part of our Tour is very nice and takes us through Goshen Canyon, which is a little known wonder of scenic roadway. In the past, some have come with us to Nephi where we will have one of our Drain & Gain stops. From Nephi, you have options of retracing the route back to SLC, taking the Mt. Nebo Loop road which is a great, twisty road we've used for some Fall Colour Tours, continue on with us to Gunnison and back north on US Hwy 89, or continue on as far as you'd like. If you've ever thought about going on the Memorial Day Tour, this is a great time to travel with many of the seasoned members, part way on our longer trip. All are welcome to join us!

In "Western Movie Town," Kanab, the **Best** Western Red Hills will be our headquarter hotel. I know of several others that have reservations at other establishments in town, too. Sunday, there will be a group headed out to the North Rim of the Grand Canyon for a view of this Wonder of the World that only a few ever see from this perspective. Many other attractions are in and around town, so the problem will be what to do or go see. More info on this later.

We have arranged for the **Rocking V Cafe**, which is literally across the street from the Red Hills, to accept our group for dinner Sunday night.

The reservation is for 5pm and since this is a VERY popular eatery in Kanab, we need to be timely on our arrival for dinner. We will have our traditional sing-a-long, I hope, later in the evening.

Monday, is our normal return day and several smaller groups traditionally take off at various times. Perhaps a stop at the restaurant at Bryce that serves the wonderfully delicious and large pancakes? There are a couple of us, also, that are staying over one additional night and returning to SLC on Tuesday, hoping to avoid some of the Memorial Day traffic. Jim Stover, Roger Davis




ONCE AROUND THE LAKE

What a nice way to spend a morning. First meeting friends, comes back for. That location is close to Hwy 89 and Harriold and new at MoJo Fly Thru Coffee and Claudia mixing an son so all motored on back down toward SLC on the Bench, eye-opener Crème Brule Latte, I mean what could be better? smiling and full after a nice warm day of the most interesting On the road with a few of our downtown members with Ad- and varied driving you can pack into under 100 miles, city to am & Rebecca in their F Type Jaguar black beauty that will country lanes to lakeside farmlands to a steep grade, vistas, now be called the Batmobile. North we go toward Kaysville down and back. with a little split in the group at the stone bridge in Bountiful Ever perfect day once again. but all back together at 500 to Main and all together now. In Here is the list. The usual disclaimers apply. Sorry if we Kaysville we met up with John & Barb Progess and others. missed someone, spelled your name incorrectly, or have of-After that short pit stop it was up 89, through the devil con- fended you in any way. struction on Harrison to Rainbow Gardens. Made good time to there so we had a leisure like stop and got to regroup and These are the people who signed in: visit, all making the kink in the road on 20th. Then by El Monte golf course just fine. Once on 12th. / Hwy 39 it was John & Barb Progess around Pineview Res. to Huntsville, Eden, and Liberty. We Werner Prochaska are into the high country now but that is not evident but in Mark Brezoff Liberty they get 12 feet of snow in the winter. Now it gets Rob & Mary Foye fun when we hit the Grade up to North Ogden Divide and it's Jon Hermance serious. I keep the pace brisk so all could hit that running in Paul Jaroch best gear. Up top at the Monument we pull in to the parking Paul Carlsen area with snow all around the north facing hills. It is brisk up Jerry Bletzacker there and then I realize that Steen & Arlene are from Provo Steen & Arlene Sorensen and their hood is down but all is well. See there is a major Roger & Jill Davis temperature change from the Valley floor to the top but no Steve Miller gripes at all from anyone. Coming down the Grade towards Adam Paulson North Ogden the elevation is clear with the vast view out to Larry Farrington Promontory Point and way beyond in the clear crisp air. I Gary Lindstrom braked it way down so everyone could take a look out over Mat Brown the Lake. Down in North Ogden Paul Carl showed us a great Louay Chebib way onto the start of Harrison and it is way better than Wash- Bruce & Nan Oblad ington, keeping us up on the Bench to enjoy the view over the Donna & Pat Rich Lake. On to Steiny's new location and all the streams and David Christensen waterfalls were in full operation there at the corporate build- Rob & Mary Foye ing. The fare was their usual which is their trademark, anyone can draw a beer but at Steiny's it the food what everyone


-Paul Jaroch



Once Around the Lake, April 11, 2015



Once Around the Lake, April 11, 2015



First time BMCU Event! Page 7 Karting at Miller Motorsports Park Apr. 18, 2015



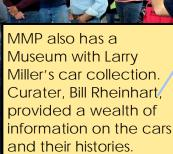
On the West Track—all to ourselves!




Our BMCU Group at MMP













Page 9



Lucas Calendar	The British Motor Club of
March 15: St. Patty's Day Social –MacCool's in Foothill Village—11am.	Utah welcomes anyone who
March 28: Eureka/Tooele Drive: Roger & Jill Davis.	owns or is a fan of classic
April 11: Once Around the Lake Run: Paul Jaroch	British cars and trucks.
April 18: Karting at Miller Motorsports Park, Toole, Kevin Cowan	Membership is free. If you
May 2: Chalk Creek Canyon and Lincoln Hwy: Rob Foye.	are not a member and would
May 23: Kanab Memorial Day Tour: Jim Stover and Roger & Jill Davis.	like to join, go to our Con-
June 20: British Field Day (BFD) Liberty Park SLC, Jon Hermance, Set up June 19. June 27: Fairview Drive: Doug & Peggy Wright.	tact page and let us know!
July 12: Monte Cristo & Garden City Drive: Larry Farrington.	If you would like to attend
August 15: Alpine Loop Run and BBQ: Drew Frink Cooks:	any of our events, you must
Roger & Jill Davis.	adhere to the following
September 7, 2015: Miner's Day Parade, Park City, Drew Frink September 20: Hobble Creek Canyon Run	rules:
October 10: Fall Colour Tour—Wolf Creek Pass, Roger & Jill Davis November ?, 2015: End of Season Dinner TBD, Jim Stover	 Show Up! Have fun!

Please send ideas, suggestions, comments, articles, and/or photos for the BMCU Newsletter to the editor: robbfoye@gmail.com

